







# **Digital Elevation Models in GIS**


#### By Dr. Charalampos (Haris) Skoulikaris <u>hskoulik@civil.auth.gr</u>

Friday, 10/12/2021

Aristotle University of Thessaloniki (AUTh) - Winter school on Water resources management Thessaloniki, 6-17 December 2021



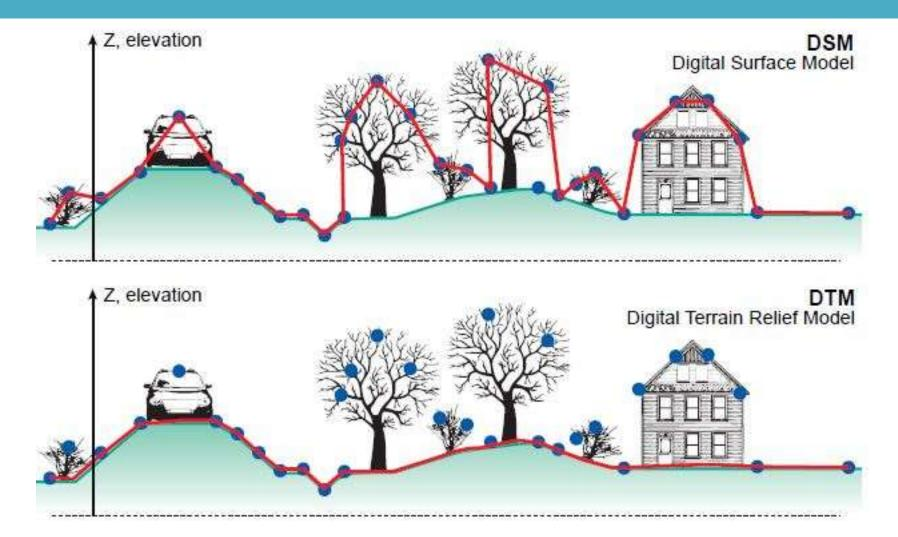
- A Digital Elevation Model (DEM) or Digital Terrain Modem (DTM) is a representation of the bare ground (bare earth) topographic surface of the Earth excluding trees, buildings, and any other surface objects.
- A Digital Surface Model (DSM) is an elevation model that captures both the environment's natural and artificial features. It includes e.g., the tops of buildings, trees, powerlines, and any other objects.



Example of DEM/DTM

Example of DSM



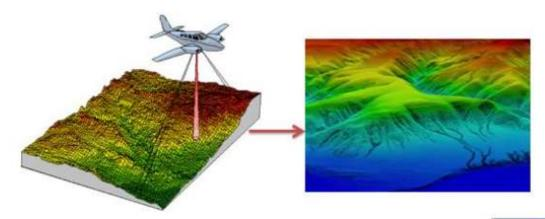


#### The difference between DSM and DTM

Image Source: https://www.cdema.org/virtuallibrary/index.php/charim-hbook/data-management-book/3-base-data-collection/3-2-digital-elevation-models

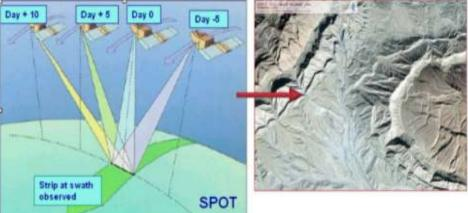
**Swar**M

DEMs can be generated by various field, remote, and laboratory techniques: conventional topographic surveys, kinematic GPS surveys, analogue, radar techniques, laser surveys, and digitizing of contours.



#### Figure: LiDAR and the DEM

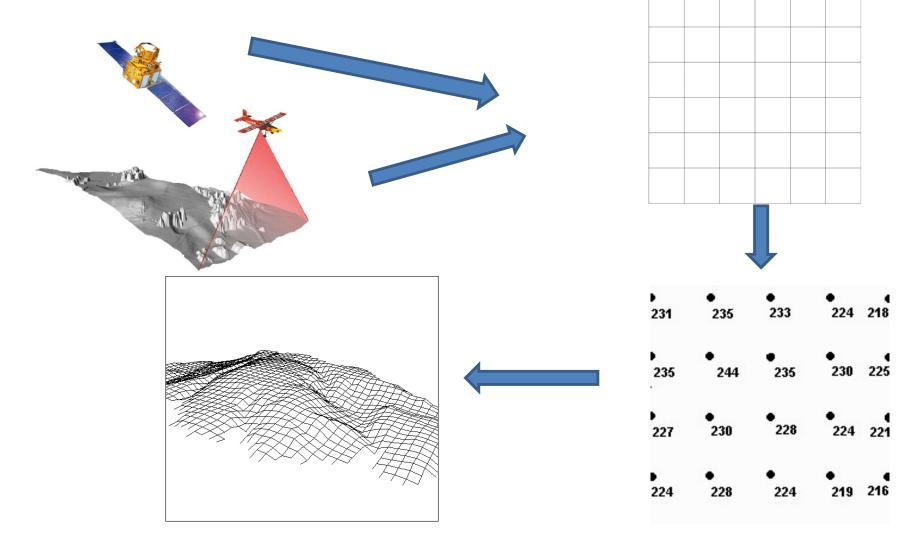
Figure: SPOT 5 Stereo capability and the DEM



Images Source: https://www.cdema.org/virtuallibrary/index.php/charim-hbook/data-management-book/3-base-data-collection/3-2-digital-elevation-models

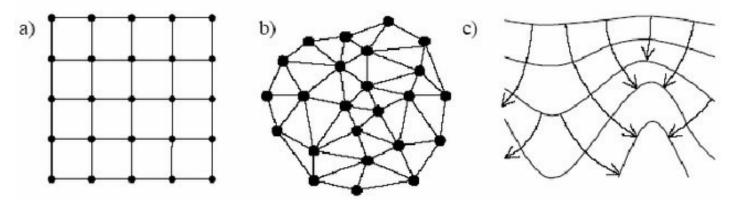


DEM: represents to grid formats of the altitude points at specific x,y coordinates and at various resolutions (5m, 30m, 50m, etc.). Each point of the grid (usually the upper left corner of each cell)





#### The most common type of DEMs:



Typical DEM data structures: a) DEM grid; b)TIN; c) Contours (by Moore et al.,1991).

#### **DEM sources:**

- Earth Science Data Systems (ESDS) Program
- EU Copernicus programme

Digital Terrain Models - DTMs Data availability

http://eros.usgs.gov/#/Find\_Data/Products\_and\_Da ta\_Available/Elevation\_Products

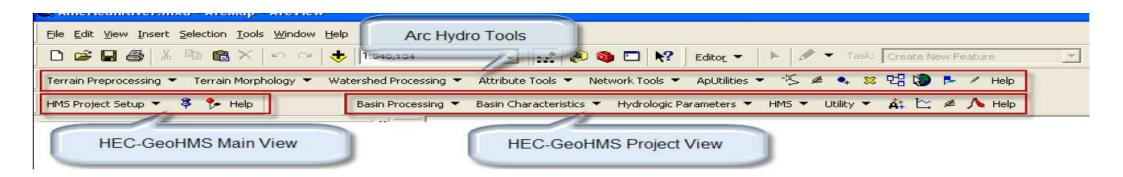
- <u>Shuttle Radar Topography Mission (SRTM)</u> <u>Research Grade</u>
- 3 arc second (90 meter)
- <u>Global 30 Arc-Second Elevation Dataset (GTOPO30)</u>
   Global 1-km

## Geospatial Hydrologic Modeling System GeoHMS

- U.S. Army Corps of Engineers (USACE) Hydrologic Engineering Center (HEC)
- HEC-HMS: Hydrologic Modeling System <u>http://www.hec.usace.army.mil/software/hec-hms/</u>

 HEC-GeoHMS: Geospatial HMS <u>http://www.hec.usace.army.mil/software/hec-geohms/index.html</u>

## **GeoHMS: A cascade of GIS based tools**



1. Arc Hydro Tools (ESRI)

2. HEC-GeoHMS Main View (USAGE)

3. HEC-GeoHMS Project View (USAGE)

# **DEMs in ArcGIS**



e Edit Yiew Bookmarks Insert Selection To		
	★       ★	
	or cossing 🕆 Terrain Morphology 🕆 Watershed Processing 🕆 Attribute Tools 🕆 Network Tools 🥆 ApUtilities 🥆 🏂 🄌 🔹 😤 😲 🍺 🕨 Help 🛛 Basin Processing 🕆 Basin Characteristics 🕆 Hydrologic Parameters 🕆 HMS 🗸 Utility	the a A use
	A construction of the second se	• #+ L, >= /• nep
🥩 Layers ⊕ 🗆 Fil		
Z_41_4.ASC		
Value High : 2147483647		
Low : -2147483648		
	*	
	₩	
	A A A A A A A A A A A A A A A A A A A	
	- F	
ay Source Selection		
		39,803 Decimal Degrees
start 🚺 🕫 🖪 🌈 🕹 🛛 🕹 🕫	istory 🏠 F:\Hydrode 🔁 HEC-GeoHM 🚇 'Eyypaqool 🗢 I:\ 🏩 H:\POSTDOC 🔍 Untitled - Arc 📎 Adobe Photo 🦉 I.GLF - Paint EN 🔳 🖼 🕉 😋 🍪 🥵 🛱 🤹	and the second se


### **DEM: Fill Sinks**

exercise1.mxd - ArcMap - ArcV	/iew	
Eile Edit View Bookmarks Insert Sele	ection <u>T</u> ools <u>W</u> indow <u>H</u> elp	
D 🚅 🖬 🚑 🐰 🖻 🎕 X	n e 🔶 📃 🛃	? 🔊 🚳 🖸 ≽ 🙌 🔆 🛱 XTools Pro 🕶 🏥 🥒 🚳 🔞 🗑 🗑 🖛 🔞 💂
Editor 👻 🕨 🖉 👻 Task: Create		✓ (*) III △ Georeferencing ▼ Layer: Z_41_4.ASC ▼ (*) ▼ ↓* III
HMS Project Setup 🔻 🖇 🐤 Help	and the second	tershed Processing 🔻 Attribute Tools 🔻 Network Tools 🔻 ApUtilities 🖛 🏂 🄌 🔩 躍 🥘 🏓 🖉 Help 🛛 Basin Processing 🕆 Basin Characteristics 🕆 Hydrologic Parameters 🕆 HMS 🕆 Utility 🕆 🎎 🗠 🙏 Help
	Data Management Terrain Preprocessing	
∃ 🛃 Layers □ 🔲 Fil	DEM Manipulation	Data Management DEM Manipulation
Value	Flow Direction	
High : 2915	Flow Direction with Sinks	DEM Reconditioning
Low : -22	Adjust Flow Direction in Lakes	Assign Stream Slope
Value	Flow Accumulation	Burn Stream Slope
High : 2147483647	Stream Definition	Build Walls
Low : -2147483648	Stream Segmentation	Sink Prescreening
	Flow Direction with Streams Drainage Line from Stream	Sink Evaluation
	Stream Segmentation from Drainage Line	Depression Evaluation
	Combine Stream Link and Sink Link	Sink Selection
	Catchment Grid Delineation	
	Catchment Polygon Processing	
	Drainage Line Processing	
	Adjoint Catchment Processing	
	Drainage Point Processing	
	Longest Flow Path for Catchments	
	Longest Flow Path for Adjoint Catchments Accumulate Shapes	
	Slope	
	Slope greater than 30	
	Slope greater than 30 and facing North	
	Weighted Flow Accumulation	
Lui Source Selection		
isplay Source Selection	000	18.232 42.306 Decimal Degrees
start 🔰 🖻 🗈 🌈 🕹	🕘 HEC History 🏠 F:\Hydrode 📆	a HEC-GeoHM 🔮 TEyypapol 🗢 I:\ 🍙 H:\POSTDOC 🔇 Untitled - Arc 🐧 Adobe Photo 🦉 1.PNG - Paint EN 📕 🖬 🗞 😪 🏶 🍕 🕏 🌾 😨 🎐 🖉 📟 🧠 💽 1:13

### **DEM: Fill Sinks**

xercise1.mxd - ArcMap - ArcView	
Edit View Bookmarks Insert Selection Tools Wind	
	🔄 📝 🍭 🚳 🖸 🎠 🎀 🔆 鬱 XTools Pro 🔻 評 🥒 1 1 1 1 1 1 1 1 1 1 1 1 1 1 1 1 1 1
or 🔸 🕨 🖉 🔹 Task: Create New Feature	Target: Secreferencing V Layer: Z_41_4ASC V V
5 Project Setup 🔻 🔻 🐤 Help 🗌 Terrain Preproce:	essing 🔻 Terrain Morphology 🔻 Watershed Processing 🔻 Attribute Tools 🔻 Network Tools 🗶 ApUtilities 🖛 🌾 🄌 🧏 🕲 🖻 🖉 Help 🛛 Basin Processing 💌 Basin Characteristics 🖜 Hydrologic Parameters 👻 HMS 👻 Utility 🖛 🍂 🖄 Help
<ul> <li>Layers</li> <li>✓ Fil</li> <li>Value</li> <li>High : 2915</li> <li>Low : -22</li> <li>Value</li> <li>High : 2147483647</li> <li>Low : -2147483648</li> </ul>	
olay Source Selection	■ D         ■ D         ■ D         ■ D         ■           18.232         42.615         Decimal Degrees

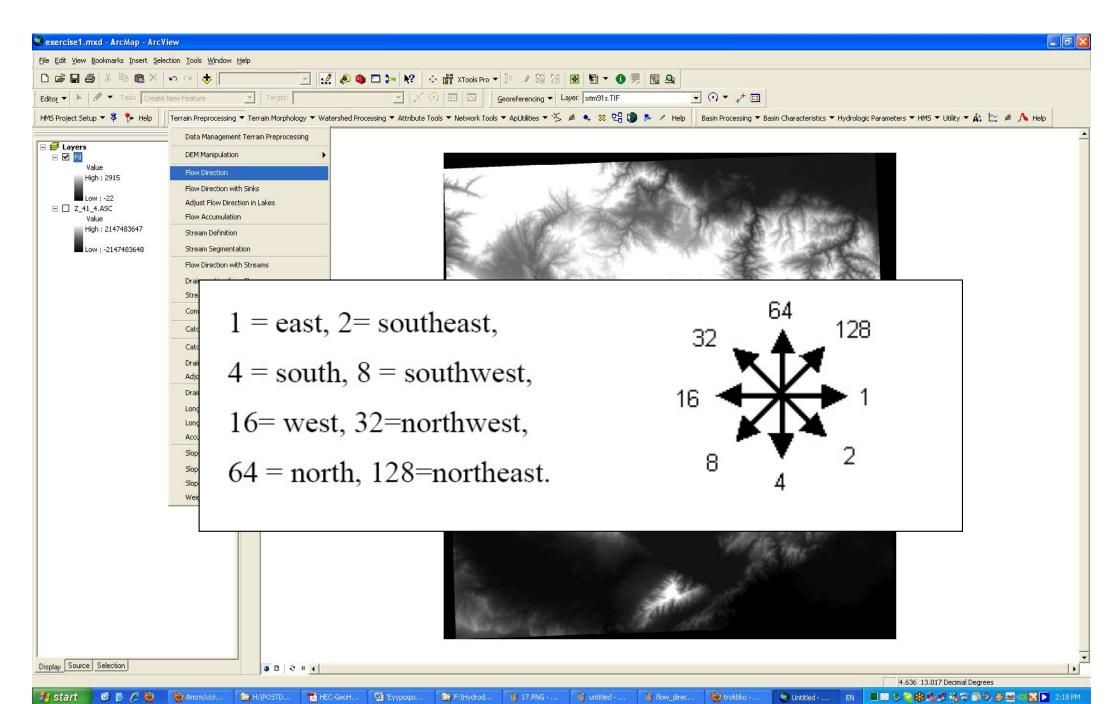
### **DEM: Focus on a specific area**



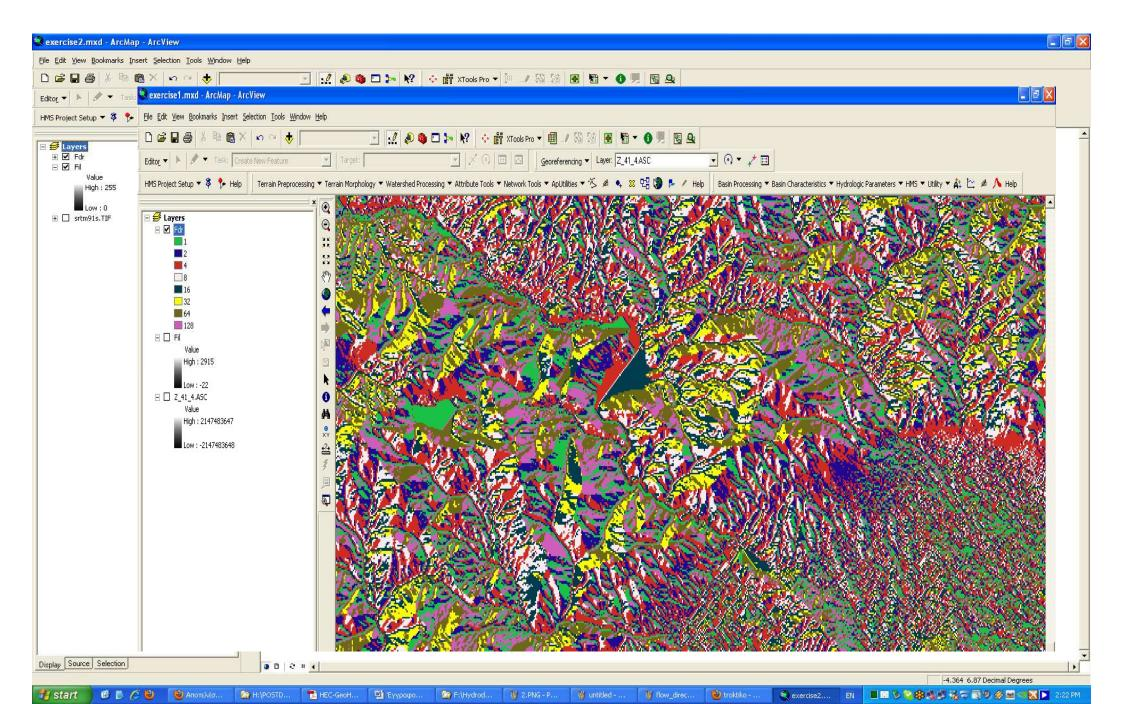
## **DEM: Focus on a specific area**

Value         XX           High: 255         53           Low: 0         (27)	Edit View Bookmarks Insert Selection Tools Wind	ow Help
IPProject Stup * * Heb Terran Preprocessing * Terran Morphology * Watersted Processing * Attribute Tools * ApUtilities * * * # * * * * * * * * * * * * * * *		
Value Hugh: 255 B stm91s.ITF	tor 🔹 🕨 🖉 👻 Task: 🛛 Greate New Feature	Target: 🔽 X (?) 🗉 🖂 🛛 Georeferencing 🕶 Layer: stm91s.TIF 💽 💽 🐨 💉 🖽
Value Hugh: 255 B stm91s.ITF	5 Project Setup 🔻 💈 🐤 Help 🛛 Terrain Preproce:	sing 🔻 Terrain Morphology 🔻 Watershed Processing 🔻 Attribute Tools 🔻 Network Tools 🖛 ApUtilities 🖛 🌾 🄌 🗣 🕿 🔁 🌘 🕨 🖉 Help 🛛 Basin Processing 💌 Basin Characteristics 🖛 Hydrologic Parameters 🖛 HMS 🖛 Utility 🖛 🍂 🗠 🔺 🔥
	Eavers     Interface     Interface	

#### **DEM: Flow Direction**



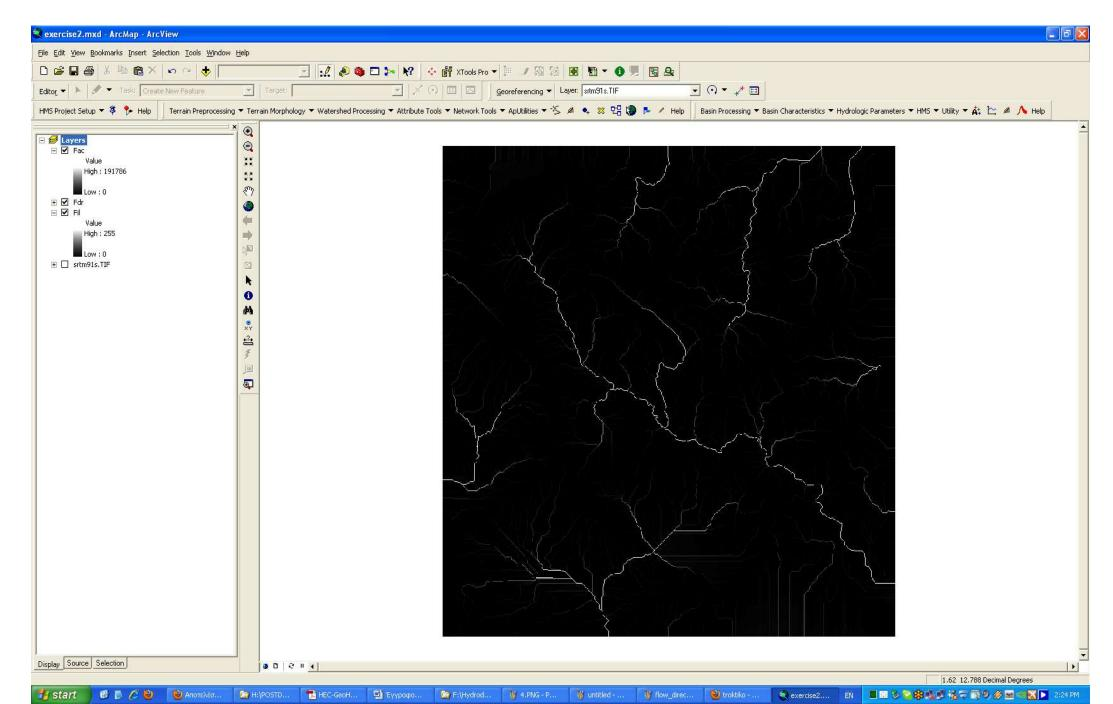
#### **DEM: Flow Direction**



#### **DEM: Flow Accumulation**

	ArcView	
e <u>E</u> dit <u>V</u> iew <u>B</u> ookmarks <u>I</u> nsert		
		🗅 ≽ 🕅 XTools Pro 👻 🌆 🖉 🐼 🐼 🖪 🕈 🐨 🥵 🔜
ditor 🕶 🕨 🕨 🗸 Task: Gri	eate New Feature	✓ ··· · · · · · · · · · · · · · · · · ·
MS Project Setup 🔻 💐 🐤 Help	Terrain Preprocessing 🔻 Terrain Morphology 💌 Watershed Process	sing 💌 Attribute Tools 💌 Network Tools 💌 ApUtilities 💌 🌾 🄌 🗣 🕺 📽 🌘 😕 🖉 Help 🛛 Basin Processing 💌 Basin Characteristics 🐃 Hydrologic Parameters 🐃 HMS 🖜 Utility 🖛 🍂 🖄 🖉 🖉 🗛 Nelep
	Data Management Terrain Preprocessing	
Element     Element	DEM Manipulation	
E 🗹 Fil Value	Flow Direction	
High : 255	Flow Direction with Sinks	
Low : 0	Adjust Flow Direction in Lakes	
🛨 🔲 srtm91s.TIF	Flow Accumulation	
	Stream Definition	
	Stream Segmentation Flow Direction with Streams	
	Drainage Line from Stream	A Contraction of the second
	Stream Segmentation from Drainage Line	
	Combine Stream Link and Sink Link	UP TO BE AND A PARTY AND A
	Catchment Grid Delineation	
	Catchment Polygon Processing	
	Drainage Line Processing	
	Adjoint Catchment Processing	
	Drainage Point Processing	
	Longest Flow Path for Catchments Longest Flow Path for Adjoint Catchments	
	Accumulate Shapes	
	Slope	
	Slope greater than 30	
	Slope greater than 30 and facing North	
	Weighted Flow Accumulation	
lay Source Selection		
mine flow accumulation grid		-4.627 9.345 Decimal Degrees

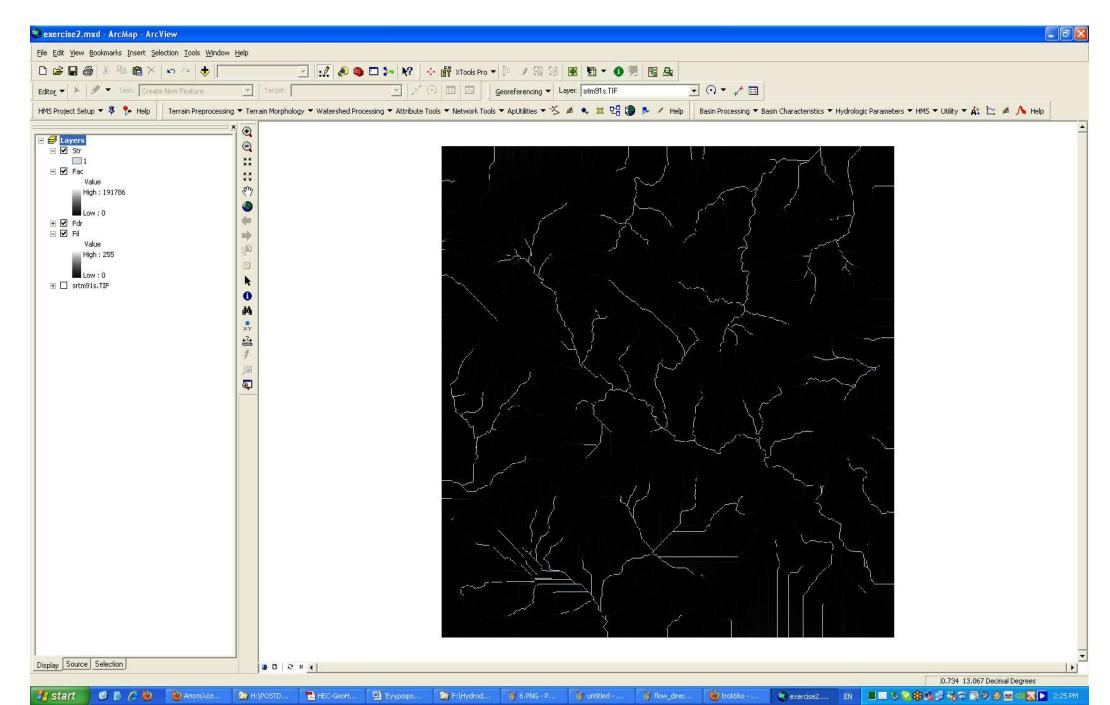
#### **DEM: Flow Accumulation**



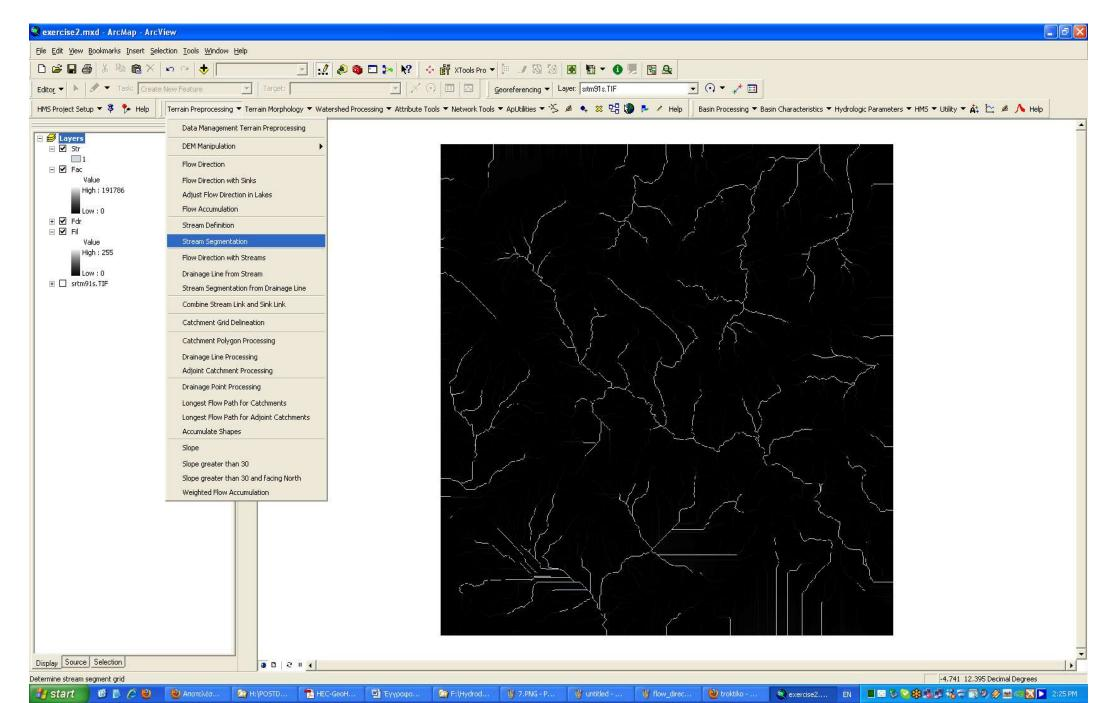
#### **DEM: Stream definition**

🍳 exercise2.mxd - ArcMap - Arc\	View	
Eile Edit Yiew Bookmarks Insert Sel	lection <u>T</u> ools <u>Wi</u> ndow <u>H</u> elp	
D 🚅 🖬 🎒 🐇 🖻 🎕 X	∞ ~ ♦	🔊 🥸 🖸 ≽ 校 💣 XTools Pro ▾ 🏥 🥒 🚳 🔞 🗑 🐨 🔹 🚱 🧕
Editor - F 🖉 - Task: Create	s New Feature	
HMS Project Setup 🔻 🏶 🐤 Help	Terrain Preprocessing 🔻 Terrain Morphology 💌 Wate	rshed Processing 🔻 Attribute Tools 🔻 Network Tools 🔻 ApUtilities 🖛 🏂 🄌 🗣 🕺 🔁 🌘 👂 🖉 Help 🛛 Basin Processing 💌 Basin Characteristics 💌 Hydrologic Parameters 👻 HMS 👻 Utility 💌 🎎 🏠 🌽 🔥 Help
	Data Management Terrain Preprocessing	
E 🛃 Layers	DEM Manipulation	
Value High : 191786	Flow Direction	
Concerned and Concerned	Flow Direction with Sinks	
Low:0 	Adjust Flow Direction in Lakes	
E 🗹 Fil	Flow Accumulation	
Value High : 255	Stream Definition	
and the second s	Stream Segmentation	
Low : 0	Flow Direction with Streams	
	Drainage Line from Stream	상태는 전쟁에서 가장 등 것이 들었다. 이 것이 같은 것이 같은 것이 같은 것이 같이 많이 했다.
	Stream Segmentation from Drainage Line	
	Combine Stream Link and Sink Link	
	Catchment Grid Delineation	
	Catchment Polygon Processing	비행 것 좀 다 있는 것 같은 것 않는 것 않는 것 같이 가지 않는 것 같은 것 같이 많이 가지 않는 것 같이 있다. 것 같은 것 같이 있는 것 같은 것 같은 것 같이 있는 것 같은 것 같은 것 같이 있는 것 같이 있는 것 같이 없다. 것 같은 것 같
	Drainage Line Processing	
	Adjoint Catchment Processing	
	Drainage Point Processing	
	Longest Flow Path for Catchments	
	Longest Flow Path for Adjoint Catchments	
	Accumulate Shapes	and the second
	Slope	
	Slope greater than 30	
	Slope greater than 30 and facing North	
	Weighted Flow Accumulation	~~~~~~~~~~~~~~~~~~~~~~~~~~~~~~~~~~~~~~
Display Source Selection	00214	
Determine synthetic stream grid based on a		-4.676 10.739 Decimal Degrees
		Geold 🕅 Sweeting 🕼 S-NG-R 🐘 unbilled . 🐘 Bow diver 🚳 kraktike . 🖉 www.co.2 🗛 🔳 🖬 🚴 🕸 👘 🕅 🖉 🖉 🖉 🖉 💭 🖉 🖉 💭 🖉

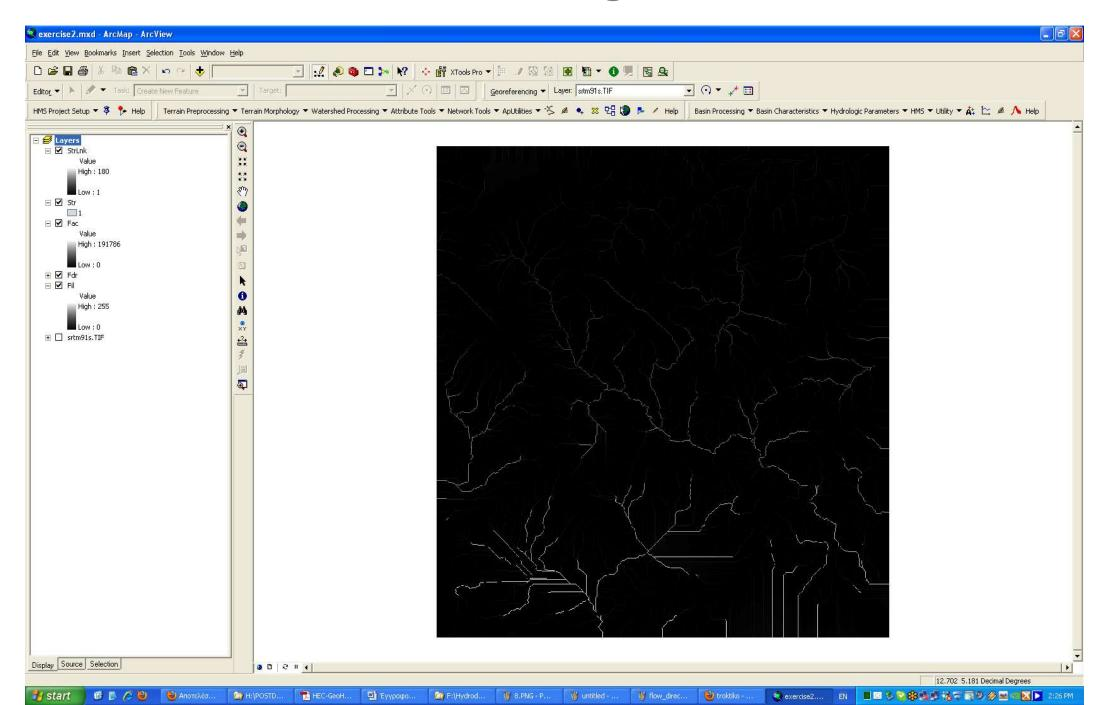
#### **DEM: Stream definition**



## Επεξεργασία ΨΜΕ: Stream segmentation



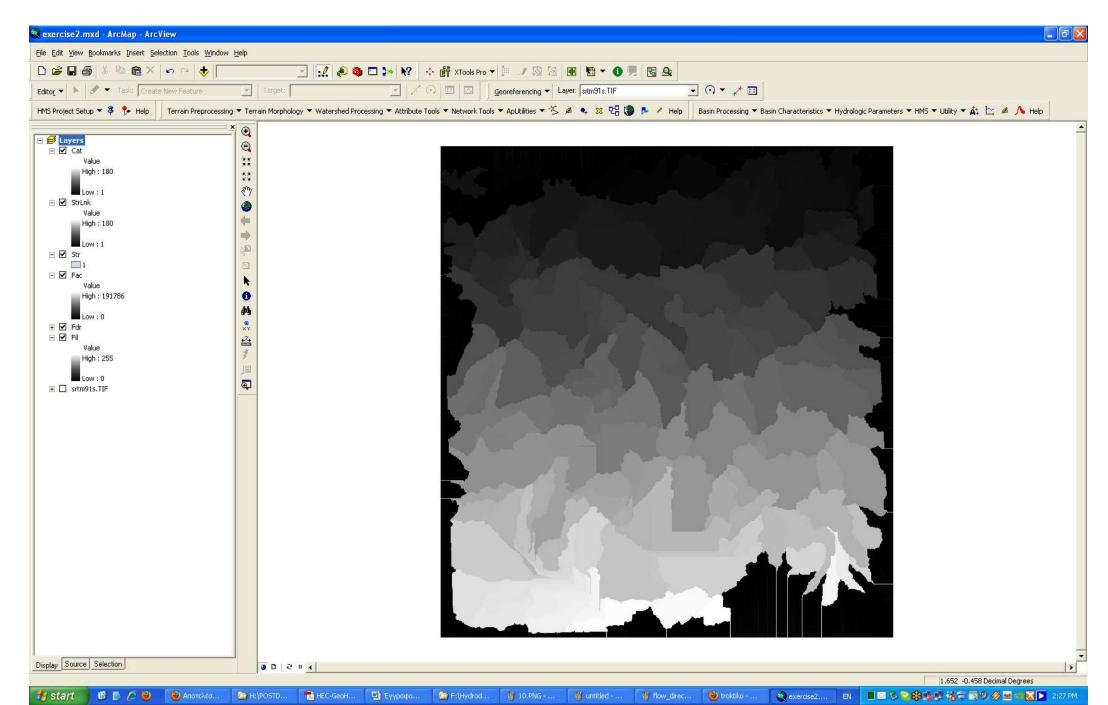
#### **DEM: Stream segmentation**



#### **DEM: Catchment Grid Delineation**

• • • • • • • • • • • • • • • • • • •		• 🖸 ≽ 😚 💣 XTools Pro ▼ 🏥 🖉 🖄 🙆 🔮 ▼ 🌖 🗏 📴 🕰
🕨 🕨 🗸 Task: Creat	te New Feature	Georeferencing V Layer: stm91s.TIF
ject Setup 🔻 ጳ 🐤 Help	Terrain Preprocessing  Terrain Morphology  Watershed Pro	cessing 🔻 Attribute Tools 🔻 Network Tools 🔻 ApUtilities 🖛 🏂 🔌 🗣 😵 圮 🐌 🖡 🥒 Help 🖉 Basin Processing 💌 Basin Characteristics 👻 Hydrologic Parameters 👻 HMS 💌 Utility 🖛 🗛 🏷 Help
	Data Management Terrain Preprocessing	
ayers 3 StrLnk	DEM Manipulation	
Value High : 180	Flow Direction	
	Flow Direction with Sinks	
Low : 1	Adjust Flow Direction in Lakes	
1	Flow Accumulation	남자 이는 것이 다니지 거야지? 그 같은 것 같아요. 그는 것 같아.
] Fac Value	Stream Definition	월 2011년 1월 1971년 1월 2012년 2월 2012년 1월 2
High : 191786	Stream Segmentation	친구 영화 없이나 못해야 했는 것이 그가도 한 동물에서 모두
Low : 0	Flow Direction with Streams	
] Fdr ] Fil	Drainage Line from Stream	성의 그렇게 부승한 동맹에 가지도 않는 것이라. 상태에 가지 않는 것이 없다.
Value	Stream Segmentation from Drainage Line	
High : 255	Combine Stream Link and Sink Link	있는 것은 이가면 그렇지? 것은 것 같아야 하지? 그렇게 물건들을
Low : 0	Catchment Grid Delineation	
srtm91s.TIF	Catchment Polygon Processing	가 신성 · · · · · · · · · · · · · · · · · ·
	Drainage Line Processing	1/ CARLEND CARLEND CONTRACT
	Adjoint Catchment Processing	A CAR AND A
	Drainage Point Processing	
	Longest Flow Path for Catchments	
	Longest Flow Path for Adjoint Catchments	
	Accumulate Shapes	
	Slope	
	Slope greater than 30 Slope greater than 30 and facing North	그는 집에 관련하는 것을 많은 것이 같은 것이 같이 있는 것을 가지 않는 것을 하는 것이 없다. 가장 같이
	Weighted Flow Accumulation	
		· '엄마, 승규가 못 줄 않는 것이 같다. 이 나무 것이 말하는 것 같은 것이 같아요. '오늘 것이 같아?'
		The second s
Source Selection		

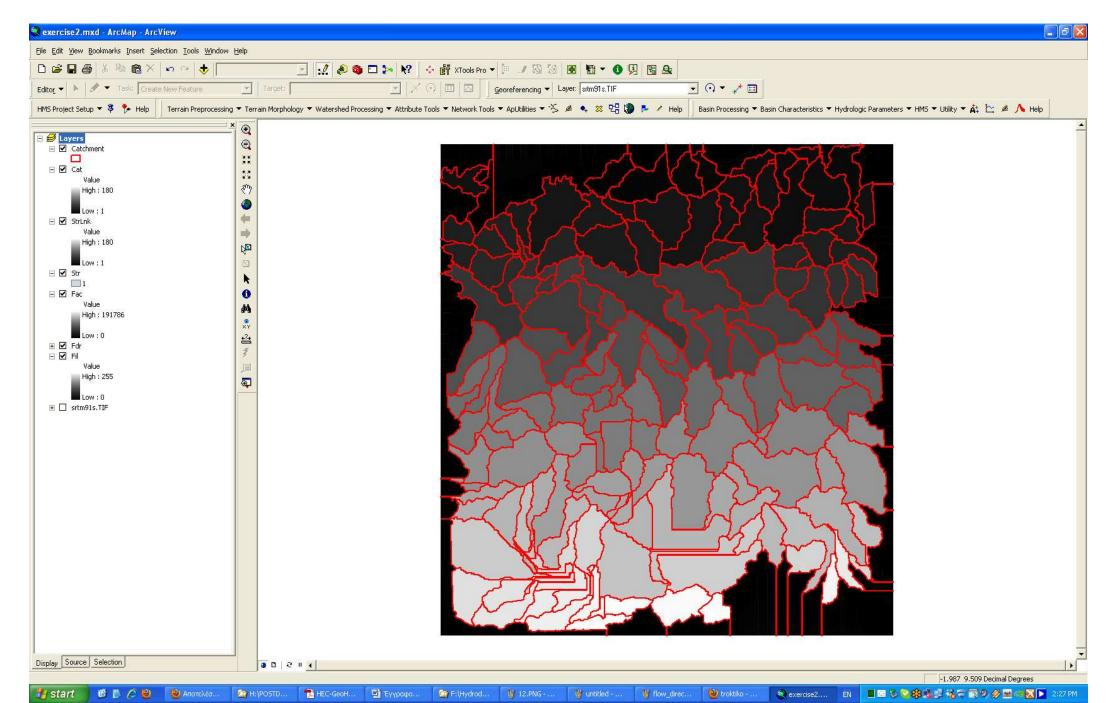
#### **DEM: Catchment Grid Delineation**



### **DEM: Catchment polygon processing**

<b>6 8 6</b> X 6 6 X		🊳 🖸 ≽ 🕅 🔆 🚰 XTools Pro ▼ 💯 🥒 🚳 🐼 💽 🛐 ▼ 🚯 🖳 📴 🗲
🛌 🕨 🕨 🗸 🔹 Task: Crea	te New Feature 🔄   Target:	✓ (*) III Georeferencing   Layer: stm91s.TIF
Project Setup 🔻 🂐 🐤 Help	Terrain Preprocessing 🔻 Terrain Morphology 💌 Watershed R	Processing 🔻 Attribute Tools 🔻 Network Tools 🔻 ApUtilities 🖛 🌾 🍬 😵 🖽 🧶 🛌 Help 🛛 Basin Processing 💌 Basin Characteristics 💌 Hydrologic Parameters 💌 HMS 👻 Utility 💌 🚓 📐 Help
	Data Management Terrain Preprocessing	
<mark>≸ Layers</mark> ☑ Cat	DEM Manipulation	
Value	Flow Direction	
High : 180	Flow Direction with Sinks	
Low : 1 StrLnk	Adjust Flow Direction in Lakes	
Value	Flow Accumulation	
High : 180	Stream Definition	
Low : 1	Stream Segmentation	
Str	Flow Direction with Streams	
🗹 Fac	Drainage Line from Stream	
Value High : 191786	Stream Segmentation from Drainage Line	
Laurence .	Combine Stream Link and Sink Link	
Low : 0	Catchment Grid Delineation	
🗹 Fil	Catchment Polygon Processing	
Value High : 255	Drainage Line Processing	
	Adjoint Catchment Processing	
Low : 0 srtm91s.TIF	Drainage Point Processing	
	Longest Flow Path for Catchments	
	Longest Flow Path for Adjoint Catchments	
	Accumulate Shapes	
	Slope	
	Slope greater than 30	
	Slope greater than 30 and facing North	
	Weighted Flow Accumulation	
Source Selection	0 D 8 H 4	

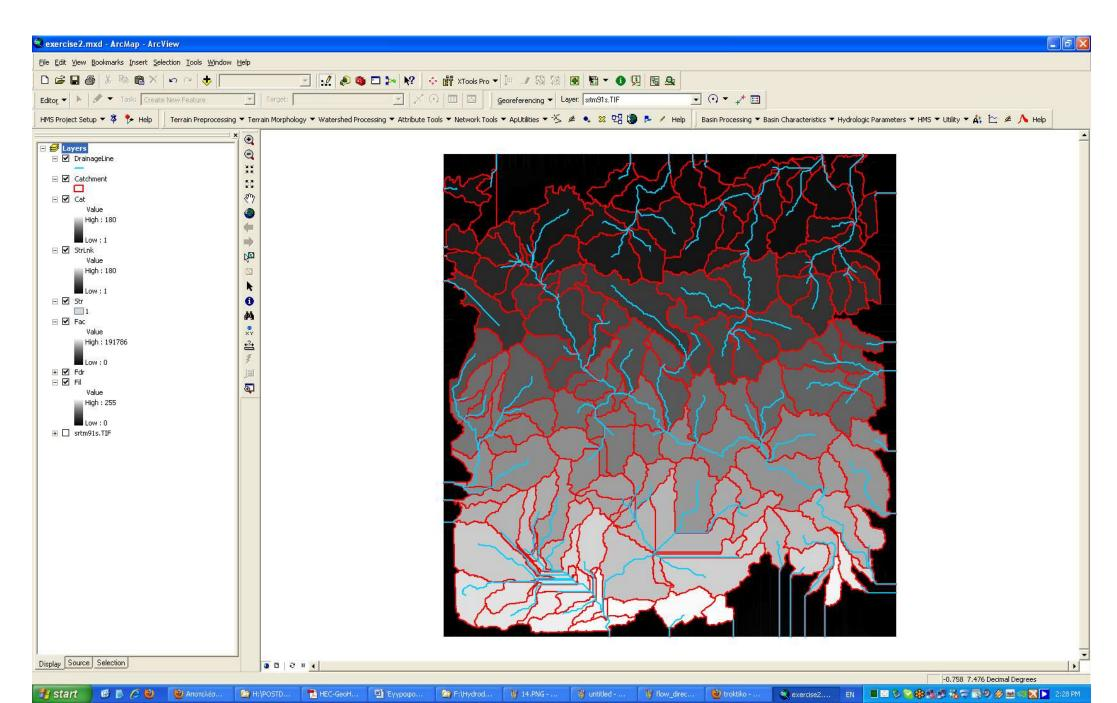
#### **DEM: Catchment polygon processing**



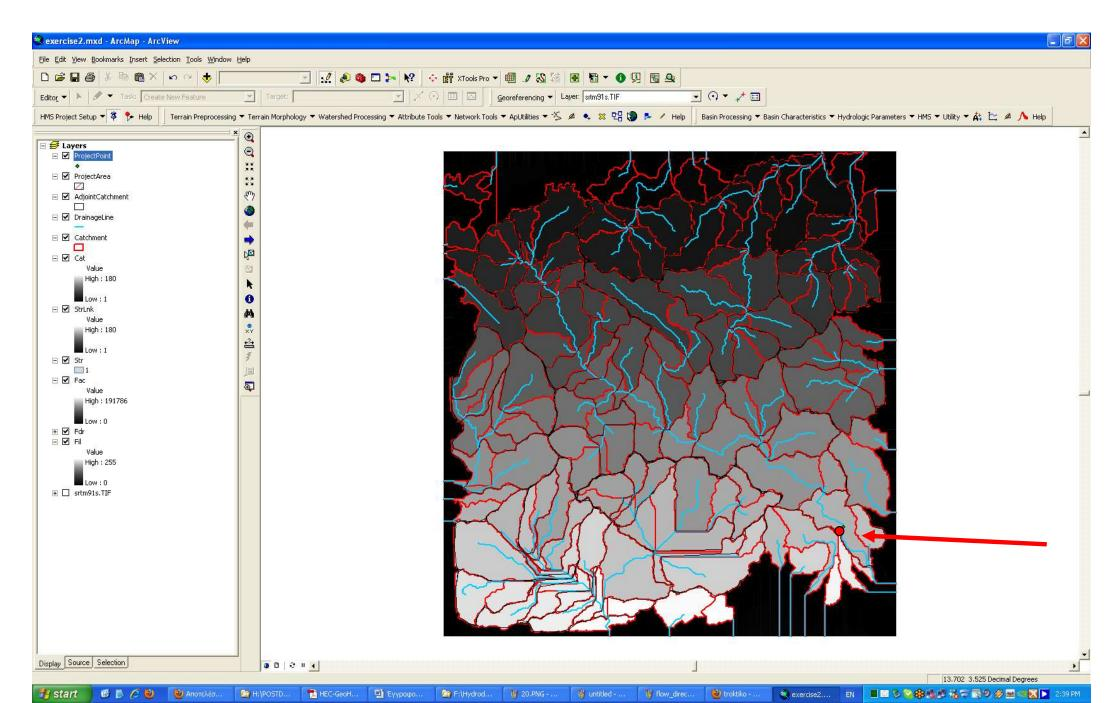
## **DEM: Drainage line processing**

ercise2.mxd - ArcMap - ArcV		
idit View Bookmarks Insert Sele 🗢 📼 🛋 IV 🗈 🛥 🗸 I		
		◎ □ >> N? ○ 前 XTools Pro ▼ 詳 / ③ 函 图 图 ▼ ● 見 图 全
👻 🕨 🖉 👻 Task: Create	Water and the second	
Project Setup 🔻 🂐 👎 Help	Terrain Preprocessing 👻 Terrain Morphology 👻 Watershed	d Processing 🔻 Attribute Tools 🔻 Network Tools 🔻 ApUtilities 🖛 🏂 🄌 🗣 😵 🔁 🐌 🏓 Help 🛛 Basin Processing 🔻 Basin Characteristics 🖛 Hydrologic Parameters 🖛 HMS 🖛 Utility 🖛 🎎 🗠 🕕 Help
- Maintainee	Data Management Terrain Preprocessing	
Layers Catchment	DEM Manipulation	
Cat	Flow Direction	and the start s
Value	Flow Direction with Sinks	and and the starting all
High : 180	Adjust Flow Direction in Lakes	my - the man it is it
Low : 1	Flow Accumulation	A A A A A A A A A A A A A A A A A A A
Value	Stream Definition	MALL AND SINCE LAND
High : 180	Stream Segmentation	She was a for the second
Low : 1	Flow Direction with Streams	Allorita Ender ( Alan)
🗹 Str	Drainage Line from Stream	a laga a man
□ 1 ✓ Fac	Stream Segmentation from Drainage Line	LYSSIN M YLVIN
Value	Combine Stream Link and Sink Link	now which there is the
High : 191786	Catchment Grid Delineation	the best which when
Low:0	Catchment Polygon Processing	$1 \times 1 \rightarrow $
☑ Fil	Drainage Line Processing	
Value High : 255	Adjoint Catchment Processing	The Cash and the second
	Drainage Point Processing	M PCAY STILLA
Low : 0	Longest Flow Path for Catchments	THE THINK I AND Y
20	Longest Flow Path for Adjoint Catchments	
	Accumulate Shapes	AWY WITTY X AT
	Slope	VY WI have read a
	Slope greater than 30	
	Slope greater than 30 and facing North	
	Weighted Flow Accumulation	my lim the share h
		and the state in the second se
		n Drof I and All
		Cat Salar years and the second
		A for the state of
Source Selection	0 0 0 4	
e streams based on a stream link g		-4.741 8.362 Decimal Degrees

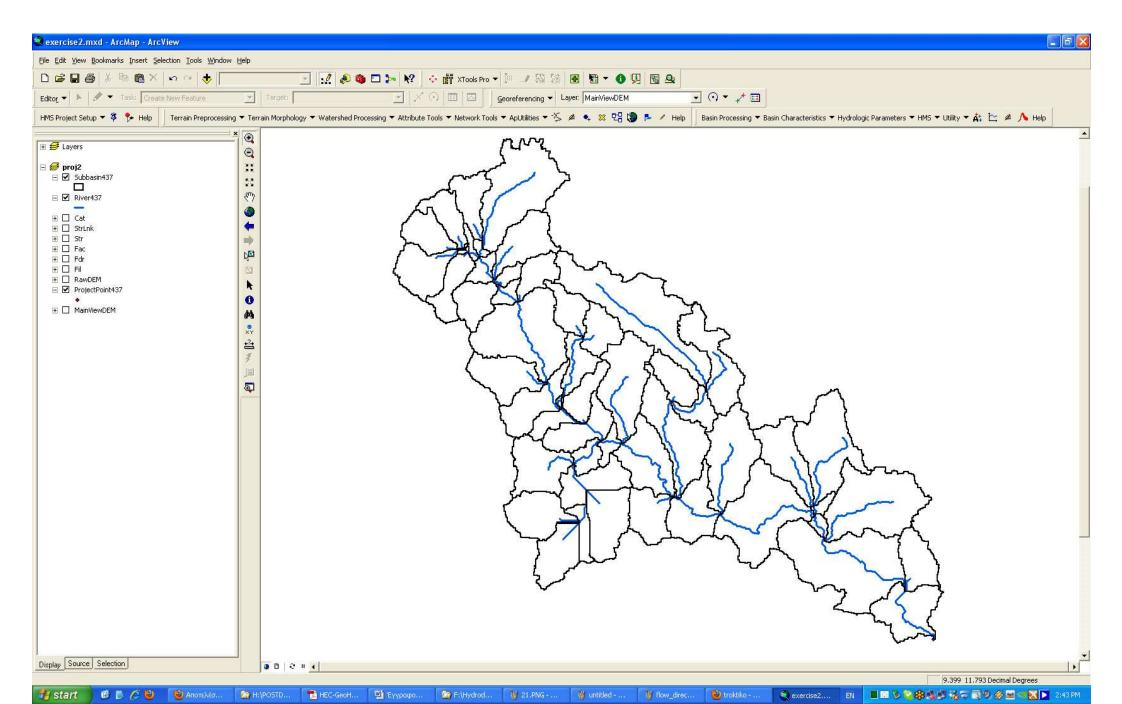
### **DEM: Drainage line processing**



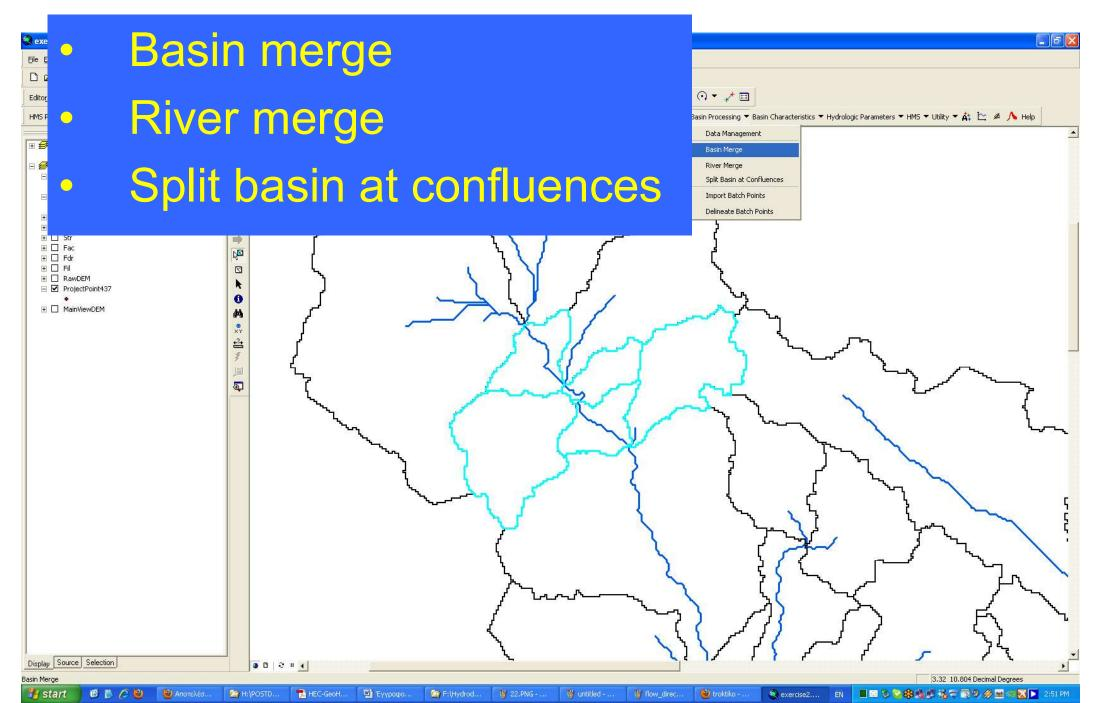
#### **DEM: Selecting of basin outlet**



#### **Basin and subbasins creation**



### **Utilities for basin editing**



### **Final basin model**

Edit View Bookmarks Insert Selection Tools Windo	low <u>H</u> elp
🖆 🖬 🚳 🐰 🖻 🛍 X 🗠 🔶 🗍	🔄 🛒 🗞 🧠 🖬 🗅 🎠 🙌 🚰 XTools Pro 🕶 🏭 🖋 🐼 🐼 🕢 🗑 🗄 🕶 🚯 🕰
tor - 🕨 🖉 - Task: Create New Feature	
	ssing 🔻 Terrain Morphology 🔻 Watershed Processing 🖛 Attribute Tools 🖛 Network Tools 🖛 ApUtilities 🖛 🌾 🄌 😵 🖫 🐌 🏓 Help 🛛 Basin Processing 🖛 Basin Characteristics 🖛 Hydrologic Parameters 🖛 HMS 🖛 Utility 🖛 🎎 🗠 🔌 Network
<pre>Layers  proj2 Subbasin437  Cat Strunk Str Fac Fac Fil RawDEM ProjectPoint437  MainViewDEM</pre>	
Course Colored	
ay Source Selection	

### **HEC GeoHMS**

As of the release of HEC-HMS version 4.8 in April 2021, there is no longer a requirement that modelers use HEC-GeoHMS to delineate elements for an HEC-HMS project.

HEC-HMS 4.9 includes GIS tools that allow modelers to delineate elements, define a discretization, compute subbasin and reach characteristics, and estimate model parameters.

